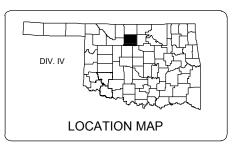
SEE SURVEY DATA SHEETS

CITY OF ENID **GARFIELD COUNTY**

PLAN OF PROPOSED

WATERLINE IMPROVEMENTS

N. CLEVELAND STREET AND W. CHESTNUT AVENUE INTERSECTION W-1406B



SCALES

| PLAN | 1"=30' |
|--------------|--------|
| PROFILE HOR. | 1"=30' |
| PROFILE VER. | 1"=5' |
| LAYOUT | 1"=100 |

CONVENTIONAL SYMBOLS

PROPOSED ROADS — -- — SECTION LINES - QUARTER SECTION LINES + FENCES — — EXISTING GRADE ---- EXISTING ROADS — — BASE LINE POWER LINES (EXISTING)
 OVERHEAD POWER LINES (EXISTING) - POWER UNDER GROUND LINES (EXISTING) — GAS LINE (EXISTING)
— SS—— SANITARY SEWER LINES (EXISTING) -ST----- STORM SEWER LINES (EXISTING) __ w____ WATER LINES (EXISTING) — FIBER OPTIC LÎNES (EXISTING) - COMMUNICATION LINES (PROPOSED) — POWER LINES (PROPOSED) -PUG — GAS LINE (PROPOSED)

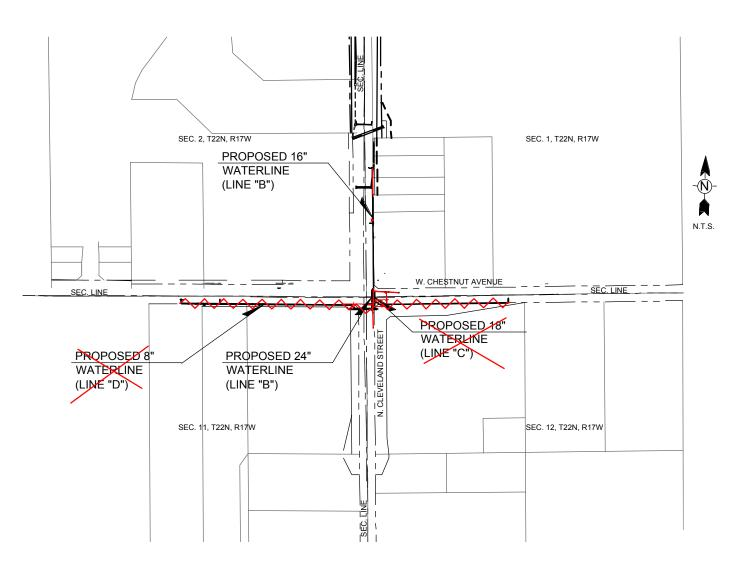
— SANITARY SEWER LINES (PROPOSED)

— STORM SEWER LINES (PROPOSED) w WATER LINES (PROPOSED)

FO FIBER OPTIC LINES (PROPOSED) 777777 BUILDINGS - DRAINAGE STRUCTURES (EXISTING)
- DRAINAGE STRUCTURES (PROPOSED) - RIGHT-OF-WAY LINES (EXISTING) RIGHT-OF-WAY LINES (PROPOSÉD) FLOWLINE (EXISTING)
FLOWLINE (PROPOSED) — TOE OF SLOPE (EXISTING

— TOE OF SLOPE (PROPOSÉD)

ANDSCAPE





RECORD DRAWING

EQUATIONS: EXCEPTIONS:


INDEX OF SHEETS

- STORMWATER MANAGEMENT PLAN SUMMARY OF PAY QUANTITY NOTES (WATERLINE)
- SUMMARY SHEET
- GEOMETRIC DATA
- PLAN & PROFILE W. CHESTNUT AVE. LINE "D"
- PLAN & PROFILE N. CLEVELAND ST. LINES "B" & "C"
- WATERLINE DETAILS
- TCP SEQUENCE OF CONSTRUCTION
- SD1-SD11 SURVEY DATA
- CITY OF ENID STANDARD DETAILS
- WD1-WD4
- WATERLINE NOTES & DETAILS

THE FOLLOWING CITY OF ENID STANDARD DRAWINGS SHALL BE REQUIRED FOR THIS PROJECT:

- WATER LINE BLOCKING DETAILS
- MISC WATER LINE CONSTRUCTION STDS (SHEETS 1 & 2) SWD - 2 TAPPING SADDLE & SERVICE TEE/WYE INSTALLATION SWD - 4
- STD CONCRETE PIER AND SEWER-WATER LINE CROSSING DETAIL SWD - 9
- PAVEMENT REPAIR FOR UTILITY CROSSING
- WATER METER VAULT 1 1/2" & 2" METER (SHEET 1) SWD - 11 WATER METER VAULT 3", 4" & 6" METER (SHEET 2)

- SEPARATE RIGHT-OF-WAY PERMITS REQUIRED BY THE CONTRACTOR FOR WATERLINE, SEWER LINE, AND PAVING TO CONSTRUCT.
- CONTRACTOR SHALL CONTACT TOM HARRISON, CITY INSPECTOR, AT 580-231-2054 TO SCHEDULE A PRE-CONSTRUCTION MEETING.
- ALL TRACER WIRE (MAIN AND SERVICE LINES) SHALL BE INTERCONNECTED SO THAT LOCATES CAN BE PERFORMED FROM A SINGLE, ENERGIZED POINT.



DATE CITY OF ENID

CITY PROJECT NO. W-1406B SHEET NO. 1

LATEST CITY OF ENID STANDARD SPECIFICATIONS & ODEQ STANDARDS FOR CONSTRUCTION ENGLISH GOVERN. APPROVED BY THE CITY OF ENID.